

Driving and Parking FAQ

Where can I drive my car? You can drive roads indicated by a solid black line on the maps in this Guide. Yaki Point Road and Hermit Road are closed to private vehicles. To access these areas, ride the free shuttle bus.

A Scenic Drive Accessibility Permit allows visitors with mobility issues entry to some areas closed to public traffic. This permit is available at entrance gates, visitor centers, and hotel lobbies.

Where can I park?

Parking lots in Grand Canyon Village

- are located near shuttle bus stops. • Parking lots 1–4 Grand Canyon Visitor Center. Lot 1 includes auto, RV, and trailer parking.
- Parking Lot A Park Headquarters
- Parking Lot B Market Plaza
- Parking Lot C near Center Road in Grand Canyon Village
- Parking Lot D Backcountry Information Center; includes auto parking in the north end and RV and trailer parking in the south end.

Where can I learn about road

Check at visitor centers or call 928-638-7496. Please slow down, take your time, and drive carefully.

What else do I need to know about

Do not stop in the road, block traffic, or park along the roadside, except where signs or lines on the road indicate it is permissible. Use pull-outs to take pictures and view wildlife.

HIKERS' EXPRESS

Shuttle Bus FAQ

to board.

shuttle bus routes?

route and its color.

when seated.

bus stops.

Are the shuttle buses free?

shuttle bus transportation.

Yes, your entrance fee includes free

How do the shuttle buses work?

Running like a city bus system, four

shuttle bus routes stop at gift shops,

visitor centers, and viewpoints. Just

wait at any bus stop and enjoy the ride.

No shuttle bus drives to Desert View.

Note: During the busy part of the

day, buses fill quickly, You may have

to wait for two or three shuttle buses

How can I tell the difference between

The front of the free, green and white

• No eating or open drink containers.

• No pets. Service animals permitted.

Collapse strollers before entering the

shuttle bus. No oversized or jogging

strollers. Remove baby-back carriers

Shuttle buses can accommodate two

or three bicycles, but not tag alongs,

baby trailers, or children's bicycles

Shuttle buses only stop at designated

with wheels less than 16 inches

(41 cm). Riders must load and

Will my wheelchair fit on the bus?

than 30 inches wide by 48 inches

Shuttle buses are equipped with ramps

to accommodate wheelchairs smaller

long (76 by 122 cm). Most motorized

scooters will not fit on shuttle buses.

unload their bicycles.

shuttle bus displays the name of the

What are the shuttle bus rules?

Express service to South Kaibab Trailhead. Shuttle bus leaves Bright Angel Lodge, then stops at the Backcountry Information Center, Grand Canyon Visitor Center, and South Kaibab Trailhead.

Bus leaves Bright Angel Lodge at:

- 5 am, 6 am, and 7 am in May
- 4 am, 5 am, and 6 am in June, July, and August
- 5 am, 6 am, and 7 am in September

Drivable park roads Village Route and bus stop Kaibab/Rim Route and bus stop Hermits Rest Route and bus stop Tusayan Route and bus stop Arrows indicate direction of travel Shuttle bus gate Paved Rim Trail / 🕅 🚫 🛵 Unpaved Rim Trail 🏌 🍪 🖍 Paved Greenway Trail // أَنْ اللَّهُ اللَّ

LEGEND

0.5 Kilometer

0.5 Mile

North \bigcirc

Drinking water

Information

Restrooms/toilets

First aid
Informat

Parking

A Picnic area

Telephone

Theater ★ Trailhead



HERMITS REST ROUTE—RED ROUTE

- 80 minutes roundtrip
- Stops at nine viewpoints • Toilets at Hopi Point
- Water, snack bar, toilets, and gift shop at Hermits Rest
- · Buses run every:
- 30 minutes 4–6:45 am

VILLAGE ROUTE—BLUE ROUTE

from some shuttle bus stops

• 15 minutes 6:15 am-7 pm

• For the last bus, be at a bus stop no

Hermits Rest

• 30 minutes 4–6:15 am

• 30 minutes 7–11 pm

later than 10:30 pm.

• 50 minutes roundtrip

• Buses run every:

- 15 minutes 6:45 am to sunset
- 30 minutes sunset to an hour after sunset
- For the last bus, be at a bus stop no later than 30 minutes after sunset.

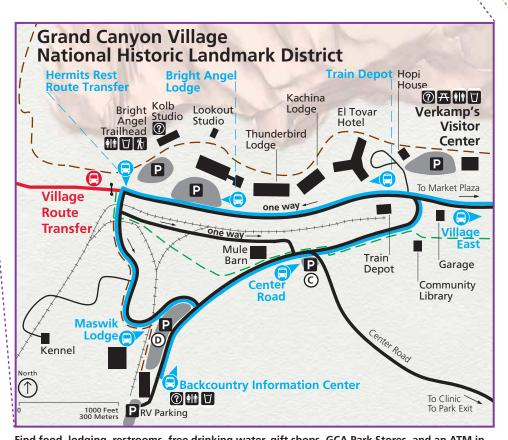
KAIBAB/RIM ROUTE—ORANGE ROUTE

Village Route Transfer

- 50 minutes roundtrip
- · Stops at several viewpoints, Grand Canyon Visitor Center, and Yavapai Geology Museum.
- · Access to South Kaibab Trailhead
- Buses run every:
- 30 minutes 4–6:30 am
- 15 minutes 6 am to one hour
- For the last bus, be at a bus stop no later then 30 minutes after sunset.

TUSAYAN ROUTE—PURPLE ROUTE PARK AND RIDE: WE'LL BE YOUR GUIDE

- 40 minutes roundtrip
- Stops at Grand Canyon Visitor Center,
- Stops at IMAX, Best Western Grand hotels, restaurants, and campgrounds Canyon Squire Inn, The Grand Hotel, • Grand Canyon views are a short walk Big E Steakhouse & Saloon, and Grand Canyon Visitor Center
 - Buses run every 20 minutes:
 - First bus leaves IMAX at 8 am; last bus leaves at 9:45 pm
 - First bus leaves Grand Canyon Visitor Center at 8:25 am; last bus leaves at 9:30 pm.



Greenway Trail

6.6mi (10.6km) from

Grand Canyon Visitor Center to IMAX in Tusayan

□ P *

Find food, lodging, restrooms, free drinking water, gift shops, GCA Park Stores, and an ATM in the Grand Canyon Village National Historic Landmark District.



Grand Canyon Park Store at

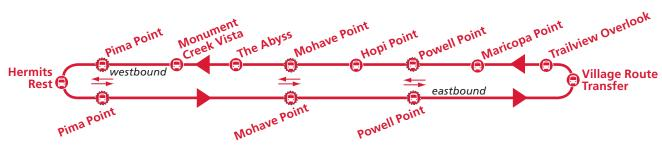
Center Plaza

Yaki Point Road

Shuttle buses only.

前天

Find food, lodging, camping, restrooms, free drinking water, groceries, gift shops, and an ATM at Market Plaza.



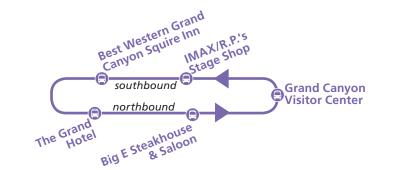
Yavapai Point and

Grand Canyon

Bright Angel Bicycles; Café at Mather Point

② P † ↑ □

Tusavan



4 Grand Canyon National Park • South Rim *The Guide* • Summer 2014 **5**